#### US 36 FLOOD RECOVERY

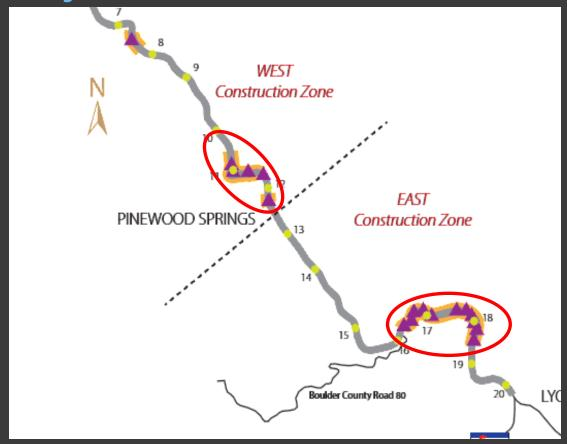
**Emergency and Permanent Repairs** 

## Project Details

- Identified as THE resilient corridor between Estes and the Front Range
- Priority is to maintain connection in the next big flood event
- Partnership between Central Federal Lands and CDOT

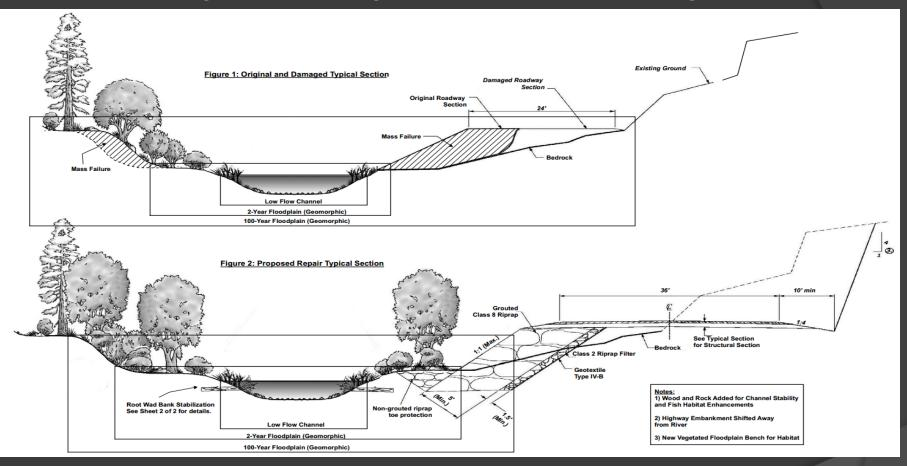


### **Project Details**



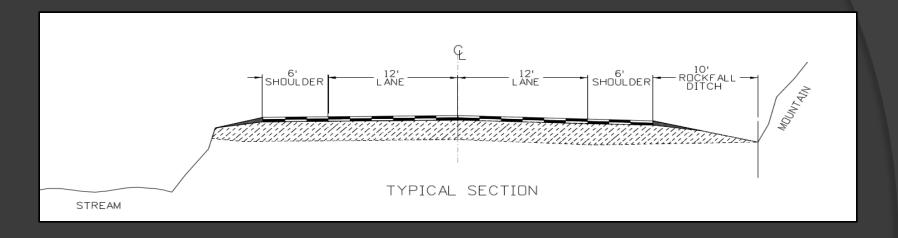
Including resiliency efforts and safety improvements in impacted areas

#### Roadway Safety & Resiliency



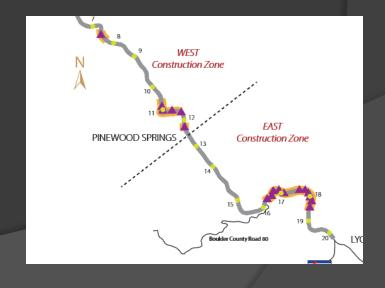
- Shifting the road away from the river and placing it on bedrock
- Shifting 5'-50' (average of 20') towards the mountainside

#### Roadway Safety & Resiliency



#### Increasing safety by:

- Adding 6' shoulders
- Adding 10' rock fall ditch to catch falling rocks from mountainside



#### Roadway Safety & Resiliency



CR 80 (Shelly's cottages)

Softening curves

#### Phase I – Emergency Repairs

- Blasting and Embankment Armoring
- Timeline Now until around May 16<sup>th</sup>
- Complete before spring runoff
- Most traffic impacts but lowest traffic volumes are January through April

# Phase I – Emergency Repairs Blasting

- Approximately 130,000 cubic yards
- Two work zones totaling almost two mile blasting length
- Excess Material will go to surrounding community projects

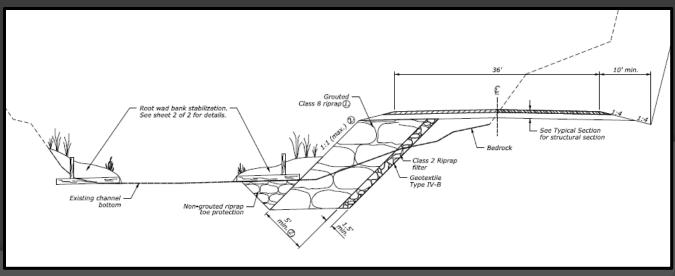


#### Phase I – Emergency Repairs

#### **Embankment Armoring**

- Need to armor before spring runoff or road is at risk
- Will use material from blasting (large 5'-6' rocks)
- Incorporate uprooted trees to promote riparian habitat





#### Phase II – Permanent Repairs

- Construct Road and install guardrail and signs
- Timeline Around May 16<sup>th</sup> to Winter 2014



#### What Does this mean for you?

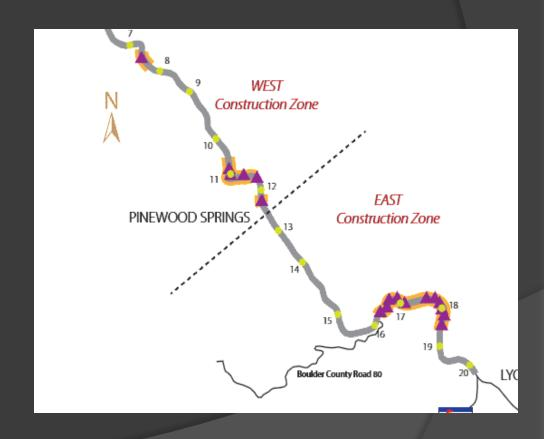
#### Work Hours

- Work could occur seven days a week and at night
- Blasting will require the most closures
  - Occur only in the daytime
  - Occur only Monday through Friday
- No work on holidays
- Will try to limit work during Estes' special events

#### What Does this mean for you?

# Traffic Control/Closures

- Seven-day advance notice for two-hour and three-hour full road closures
- Will only close East or West Work Zone so Pinewood residents will be able to enter from/exit to either Lyons or Estes
- No full road closure during weekend daytimes



#### What Does this mean for you?

#### Traffic Control/Closures

- Maximum five minute delay during two-hour
  AM and PM rush (6am-8am & 4pm-6pm)
- Maximum hour delay between approximately 9am to 4pm (will shift based on observed traffic volumes). Traffic will pass on the hour.
- Advertised and signed detours will be in place
- \*\*\*Strongly encourage use of SH 7 and US 34 as detour routes

#### Risks of Delaying the Project



**MP 7.7** 

Major safety concerns for the traveling public because there is a high probability of losing existing embankment/roadway

#### Risks of Delaying the Project

- High closure impacts during peak tourism times (traffic volume is three times greater in the summer months)
- A typical construction timeline would require at least another construction season to complete the permanent repairs, increasing impacts to motorists and cost.
- Permanent repair efforts for SH 7 and US 34 will be delayed until US 36 is complete



#### How to Contact us

- Sign up for updates at:
  - www.coloradodot.info Click on green phone in upper righthand corner & follow directions
- Telephone hotline 24 hours a day
  - 970-591-0001
- Email
  - US36FloodRepairs@PublicInfoTeam.com
- Project Webpage
  - www.coloradodot.info/projects/floodrelatedprojects
- Telephone Town Hall this Thursday
  - From 7 p.m. to 8 p.m
  - Call 877-229-8493 and enter the code 112034.